
DRAFT Transit Development Plan 2018-2023 and 2017 Annual Report



Sound Transit DRAFT Transit Development Plan 2018-2023 and 2017 Annual Report Public Hearing

Sound Transit, the Central Puget Sound Regional Transit Authority, will be holding a public hearing on Sound Transit's proposed Transit Development Plan and Annual Report. The hearing will be held:

Thursday, August 2, 2018 12:30 p.m. to 1:00 p.m. Ruth Fisher Boardroom 401 S. Jackson Street Seattle, WA 98104

Sound Transit Transit Development Plan 2018-2023 and 2017 Annual Report

INTRODUCTION

The Transit Development Plan (TDP) 2018-2023 and 2017 Annual Report provides updated information to the Washington State Department of Transportation (WSDOT) on development of the various transit components undertaken by Sound Transit—the Central Puget Sound Regional Transit Authority. Background information on Sound Transit, accomplishments during 2017 and proposed action strategies for 2018 to 2023 are included. While planning is an on-going activity among the various divisions within Sound Transit, this document attempts to capture known planning milestones through 2023.

This document is submitted per requirement of RCW 35.58.2795. As a regional transit authority, Sound Transit is required to prepare a six-year transit development plan and annual report. WSDOT may use this document to prepare an annual report for the Washington State Legislature summarizing the status of public transportation systems in the state.

I: AGENCY BACKGROUND

In March 1992, the Washington State Legislature (through RCW 81.104.040) authorized King, Pierce and Snohomish counties to create a single agency—the Central Puget Sound Regional Transit Authority, now known as Sound Transit—to develop public transit alternatives to meet the region's travel needs. The Legislature charged Sound Transit with planning, building and operating a high-capacity transportation system that connects people to their communities and jobs throughout urban areas of King, Pierce and Snohomish counties.

On Nov. 5, 1996, voters approved local funding for Sound Move, a regional high-capacity transit plan that included a 0.4 percent local sales and use tax, a 0.3 percent motor vehicle excise tax and a rental car tax to finance construction and operation of the regional transit system. Sound Move included the ST Express bus network along with high-occupancy-vehicle (HOV) lane access improvements, Sounder commuter rail and light rail.

On Nov. 4, 2008, voters approved additional local funding as part of the Sound Transit 2 (ST2) plan. This transit plan included a new 15-year construction program of light rail, commuter rail and regional bus service by extending the Sound Move taxes, as well as increasing the local sales and use tax by an additional 0.5 percent to a total of 0.9 percent.

More recently, on Nov. 8, 2016, voters approved additional local funding as part of the Sound Transit 3 (ST3) plan. This transit plan included a new 25-year construction program of light rail, commuter rail and regional bus service by extending the Sound Move and ST 2 taxes, increasing the local sales and use tax by an additional 0.5 percent to a total of 1.4 percent, increasing the motor vehicle excise tax by 0.8 percent to a total of 1.1 percent and assessing a \$0.25 property tax on every \$1,000 of assessed home values.

Sound Transit has grown from a planning agency in the late 1990s to an agency that operates light rail, express bus, commuter rail and streetcar service. The agency carried 42.8 million passengers in 2016, 46.8 million

passengers in 2017 and is expected to carry nearly 50 million passengers in 2018 on our trains and buses. We continue to build light rail extensions, transit centers and other transportation infrastructure, and are working towards implementing a new line of service for Sound Transit, bus rapid transit, along I-405 and SR 522/523.

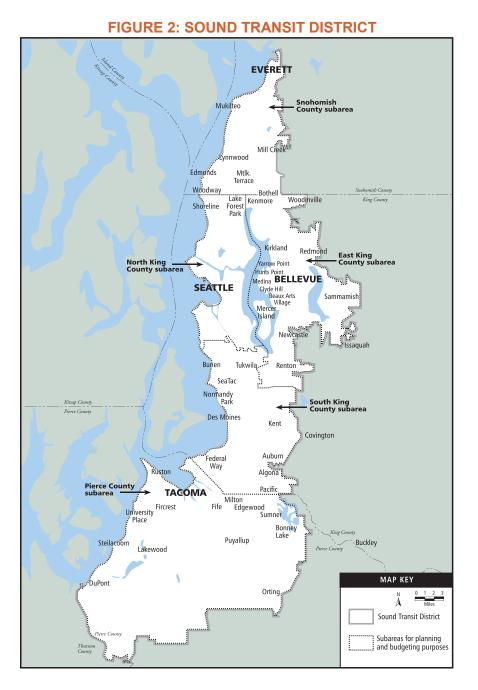
Sound Move, ST2 and ST3 provide the framework for Sound Transit service and capital projects. Although yearly refinements and updates are made as reflected in the Transit Development Plan and Annual Report, Sound Move, ST2 and ST3 continue to guide growth of the Sound Transit high-capacity transportation system.

Sound Transit Service Area

Sound Transit's taxing and service area boundary lines generally follow the urban growth boundaries created by each county in accordance with the state Growth Management Act. The Sound Transit service area

boundary was adjusted in some places in consideration of voter precinct boundaries, city limit geography. lines and For planning and budgeting purposes the district boundary divided into five was subareas, geographic each with unique system components.

Figure 2 shows the Sound Transit service district for King, Pierce and Snohomish counties.



Board of Directors

In accordance with state law RCW 81.112.030, the Sound Transit Board is comprised of 18 members, including the Washington State Secretary of Transportation and 17 locally elected officials nominated by each of the three county's executive officials and confirmed by the respective county councils. The Sound Transit Board includes the three county executives, representatives from the largest city in each county and representatives from other cities and unincorporated areas of each county. At least one-half of all appointees from each county also serve on local transit boards.

At the end of 2017, the Sound Transit Board of Directors included:

Dave Somers, Chair Snohomish County Executive

John Marchione, Vice Chair

Marilyn Strickland, Vice Chair

Nancy Backus

City of Redmond Mayor

City of Tacoma Mayor

City of Auburn Mayor

Claudia Balducci King County Councilmember

Fred Butler City of Issaquah Mayor

Dow Constantine King County Executive

Bruce Dammeier Pierce County Executive

Jenny Durkan City of Seattle Mayor

Dave Earling City of Edmonds Mayor

Rob Johnson City of Seattle Councilmember

Kent Keel City of University Place Mayor Pro Tempore

Joe McDermott King County Council Chair

Roger Millar Washington State Secretary of Transportation

Mary Moss City of Lakewood Councilmember

Paul Roberts Everett Councilmember

Dave UpthegroveKing County CouncilmemberPeter von ReichbauerKing County Councilmember

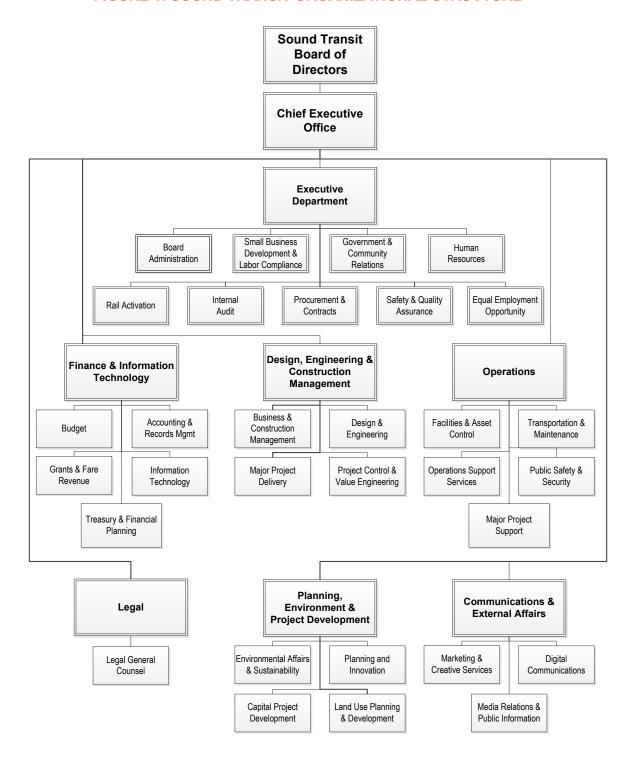
Organizational Structure

As of Dec. 31, 2017, Sound Transit employed 789 full-time equivalent employees. The total authorized positions, including unfilled positions, is 924. Sound Transit staff consisted of the following:

- 41 full-time equivalents in the Communications & External Affairs Department,
- 251 full-time equivalents in the Design, Engineering & Construction Management Department,
- 135 full-time equivalents in the Executive Department,
- 156 full-time equivalents in the Finance & Information Technology Department,
- 16 full-time equivalents in the Legal Department,
- 132 full-time equivalents in the Operations Department and
- 58 full-time equivalents in the Policy, Environment and Project Development Department.

Figure 1 provides an overview of Sound Transit's organizational structure as of the end of 2017.

FIGURE 1: SOUND TRANSIT ORGANIZATIONAL STRUCTURE



Administrative and Operational Offices

Sound Transit has the following administrative office and facility locations:

Administrative Offices

Union Station 401 S. Jackson St. Seattle, WA 98104

605 Building 605 5th Ave. S. Seattle, WA 98104

625 Building 625 5th Ave. S. Seattle, WA 98104

705 Building 705 5th Ave S. Seattle, WA 98104

5th & Jackson Building 315 5th Ave. S. Seattle, WA 98104 Modal Operations & Maintenance Facilities
Tacoma Link
802 E. 25th St.
Tacoma, WA 98421

Link 3407 Airport Way S. Seattle, WA 98134

II: SERVICE AND FARE CHARACTERISTICS



Opened:	1999
Fleet:	307
Vehicles in Maximum Service:	258
Annual Ridership:	18,374,000
Routes:	28
Adult Fare:	\$2.75 one-county
	\$3.75 multi-county



Sound Transit operates regional express bus service which connects major regional destinations throughout the Puget Sound region. Service operates from at least 2:13 a.m. to 12:12 a.m. everyday. ST Express routes range in service from weekday peak-direction only service, to frequent, all-day, bi-directional routes on both weekdays and weekends.

Given that the ST Express network connects major employment centers throughout the region, the service is more commuter oriented than most transit systems. An expanding economy means increased commuter demand during peak time periods, particularly in those centers where employee parking is limited and expensive.

In early 2014, the Sound Transit Board adopted updated Service Standards and Performance Measures that include new passenger load guidelines for ST Express. The guidelines recognize that standing passengers during peak hours are an ongoing reality and lists priorities for corrective action based on the severity of overcrowding and the amount of time passengers have to stand. Sound Transit staff continually monitors service and uses several service management tools to reduce overcrowding, including schedule adjustments to balance loads, assigning larger buses and adding extra bus trips if the budget allows.

Sound Transit contracts with partner transit agencies—Community Transit, King County Metro and Pierce Transit—to operate and maintain ST Express buses. ST Express service is operated out of Community Transit's Kasch Park Base in Everett, King County Metro's East Base in Bellevue and Pierce Transit's operations facility in Lakewood. At the end of 2017, Sound Transit owned 305 buses, with 258 used in active maximum service. As of the September 2017 service change, over three quarters of the bus fleet is equipped with Automatic Passenger Counters (APCs). As of the end of 2017, 28 ST Express regional bus routes were in operation. Below are the routes and their service characteristics:

Route Number	Express Route Description	Start Date	Days Operated	Type of Service
510	Everett – Seattle	1999	M-F	Peak Only
511	Ash Way – Seattle	1999	M-F	Peak Only
512	Everett/Lynnwood – Seattle	2011	M-F, Sa, Su	All-Day
513	Evergreen Way/Eastmont – Seattle	1999	M-F	Peak Only
522	Woodinville - Seattle	2002	M-F, Sa, Su	All-Day
532	Everett – Bellevue	1999	M-F	Peak Only
535	Lynnwood – Bellevue	1999	M-F, Sa	All-Day
540	Kirkland – University District	2000	M-F	Peak Only
541	Overlake – University District	2016	M-F	Peak Only
542	Redmond – University District	2010	M-F	All-Day
545	Redmond – Seattle	2000	M-F, Sa, Su	All-Day
550	Bellevue – Seattle	1999	M-F, Sa, Su	All-Day
554	Issaquah – Seattle	2001	M-F, Sa, Su	All-Day
555	Issaquah – Northgate	2001	M-F	Peak Only
556	Issaquah – University District – Northgate	2005	M-F	Peak Only
560	West Seattle - Sea-Tac - Bellevue	2003 ¹	M-F, Sa, Su	All-Day
566	Auburn & Kent – Overlake	2010¹	M-F	All-Day
567	Kent – Overlake	2013	M-F	Sounder Connector
574	Lakewood – Sea-Tac Airport	1999	M-F, Sa, Su	All-Day
577	Federal Way – Seattle	2006	M-F, Sa, Su	Peak Only
578	Puyallup – Seattle	2009	M-F, Sa, Su	All-Day
580	Puyallup – Lakewood	2015	M-F	Sounder Connector
586	Tacoma – University District	2002	M-F	Peak Only
590	Tacoma – Seattle	1999	M-F	Peak Only
592	DuPont – Seattle	1999	M-F	Peak Only
594	Lakewood/Tacoma – Seattle	1999	M-F, Sa, Su	All-day
595	Gig Harbor – Seattle	1999	M-F	Peak Only
596	Bonney Lake – Sumner	2012	M-F	Sounder Connector

For ST Express, Sound Transit employs a zone-based fare structure, consisting of three zones, one for each county (Pierce, King, or Snohomish County) within the Sound Transit district. Trips within one county are one zone, while those that cross a county line have a higher "multi-county" fare.

Fares were last changed in March 2016 to introduce the low income category for ST Express services. As of March 1, 2016, single-ride fares for adults are \$2.75 for one zone and \$3.75 for multi-county trips. Corresponding monthly pass prices are \$99 and \$135. Senior/disabled fares are \$1.00 for in-county trips and \$1.75 for multi-county fares and youth and low income fares are \$1.50 or \$2.75 depending on the zones described above.

Sound Transit served over 90 regional transit facilities, including Link and Sounder Stations, park-and-ride lots, freeway stations, transit centers and ferry terminals. Some stations and transit centers served by Sound Transit buses or trains are marked as "Regional T" locations. The "Regional T" sign indicates that these facilities offer regional services and connections between local and regional services.

Appendix F provides details of each facility served by Sound Transit and the service connections that are available at that facility.

¹ Predecessor route(s) may have started earlier; year of start is given for route in current or near current configuration.



Opened:	2000
Fleet:	67 railcars
	14 locomotives
Vehicles in	61 railcars
Maximum Service:	12 locomotives
Annual Ridership:	4,445,000
Track Length:	81.8 miles
Stations:	12
Adult Fare:	\$3.25 - \$5.75



Sound Transit's Sounder commuter rail operates weekday service along two corridors that radiate from Seattle's King Street Station, north to Everett and south to Tacoma/Lakewood. Both services operate largely on BNSF Railway Company tracks.

The Sounder south line began operation in September 2000 with two peak period round trips operating northbound in the morning to Seattle and southbound in the afternoon to Tacoma. Starting in 2000, Sound Transit worked closely with BNSF to gradually ramp up service levels as Sound Transit-funded track and signal improvements were constructed along the line. With the start-up of the ninth South line round trip in June 2009, Sound Transit completed implementation of the full service levels called for in the 1996 Sound Move Plan. The south line segment of Sounder was extended to Lakewood in October 2012 on track that was previously purchased from BNSF and Tacoma Rail. Two new stations opened for rail service as part of this extension, South Tacoma and Lakewood stations. The South line stations are Lakewood, South Tacoma, Tacoma Dome Station, Puyallup, Sumner, Auburn, Kent, Tukwila and King Street Station (Downtown Seattle).

The Sounder north line began operation in December 2003 with one peak period round trip operating along Burlington Northern Santa Fe (BNSF) Railway tracks between Everett and Seattle with an intermediate stop in Edmonds. Mukilteo Station opened in 2008 and additional round trips were implemented in 2005, 2007 and 2008, bringing North line commuter service to its maximum level of four round trips under Sound Transit's operating agreement with BNSF Railway.

As of the end of 2017, Sounder operated thirteen AM-peak trips into Seattle, four on the North line and nine on the South line. In addition, during the AM-peak, three reverse commute trips are operated on the South line to Tacoma. Similarly, during the PM-peak, 13 trips are operated out of Seattle, four on the North line and nine on the South line. In addition, during the PM-peak, three reverse commute trips are operated on the South line to Seattle. One midday train was introduced in September 2016 which leaves Lakewood in the late morning and returns from Seattle in the early afternoon. Sounder South line operates using seven-car trains and the North line usually operates using two, three, or five-car trains. Approximate travel times are about 60 minutes on the North line to Everett and about 55 minutes to Tacoma and 75 Minutes to Lakewood on the South line. A complete Sounder schedule can be found on the Ride the Wave Transit Guide or www.SoundTransit.org.

Both Sounder lines operate seasonal off-peak trains to sporting events in Seattle at Century Link Field and Safeco Field and the Washington State Fair in Puyallup. For event service for Mariners, Sounders FC and Seahawks games, the south line uses seven-car trains while the North line uses five-car trains.

Sound Transit owns 67 rail cars (27 cab cars, 40 coach cars) manufactured by Bombardier and 14 locomotives manufactured by the ElectroMotive Division of General Motors and Motive Power Industries. All Sounder rail cars are equipped with APCs on every door. Sound Transit contracts with BNSF to operate its Sounder service and with Amtrak for maintenance of the fleet. Maintenance activities are carried out at Amtrak's Holgate yard in Seattle's SODO District.

For Sounder, single-ride fares for adult riders range from \$3.25 to \$5.75 and are based on the distance traveled. The price of a Sounder ticket starts with a base fare of \$3.05. A per-mile charge of \$0.055 is added to the base fare and the sum is rounded to the nearest quarter to determine the final cost of the trip. As with ST Express, fares were changed in March 2016 to introduce the low income category. Corresponding monthly pass prices range between \$117 and \$207. Senior/disabled fares are approximately 50% of the adult fare and youth and low income fares are discounted approximately 25% from the adult fare. One-way or round-trip paper tickets (as well as monthly passes or E-purse value on ORCA cards, as described below) may be purchased from Ticket Vending Machines located at all Sounder stations and proof of payment must be carried by passengers at all times onboard Sounder or at the station platforms. Roving fare enforcement officers routinely patrol the trains and station platforms to ensure proper fare payment and to assist passengers in purchasing the correct fare. Additionally under RailPlus, an agreement between Sound Transit and Amtrak, passengers with valid regional passes may ride Amtrak Cascades trains that operate between Seattle, Edmonds and Everett. Likewise, Sounder will honor Amtrak tickets between these locations.

All Sounder commuter rail stations have bus transportation connections located directly at the station or within a short walking distance. Bus service schedules are often synchronized to the train schedule to allow passengers the opportunity to complete a seamless transit trip. In addition, Sounder shares Seattle's King Street Station with Amtrak, facilitating connections between the two services.



Tacoma Link

Opened:	2003
Fleet:	3 (5 on order)
Vehicles in Maximum Service:	2
Annual Ridership:	967,000
Track Length:	1.6 miles (expanding to 4.0 miles in 2022)
Stations:	6
Fare:	Free through 2022



Tacoma Link, opened in 2003, is a 1.6-mile light rail line connecting the Tacoma Dome and the Theater District in Downtown Tacoma. There are four intermediate stations at S. 25th Street, Union Station, Convention Center and Commerce Street. To operate Tacoma Link, Sound Transit owns three electric-powered light rail vehicles manufactured by Inekon and Skoda Dopravni Technica of the Czech Republic. All vehicles are equipped with APCs. Sound Transit operates and maintains the vehicles out of its Tacoma Link Operations & Maintenance Facility. A maximum of two light rail cars are scheduled, with the third car available as a spare. The Tacoma Link alignment is approximately half double-track and half single-track, with a scheduled end-to-end running time of approximately 12 minutes each way.

Four of the six Tacoma Link light rail stations provide intermodal public transportation connections, including local and express bus service at zones along Commerce Street. The Tacoma Dome Station, at the south end of the line, provides connections to Sounder commuter rail, ST Express bus service, Pierce Transit local bus service, Intercity Transit bus service to Olympia/Thurston County and Greyhound intercity service. In addition, Tacoma's Amtrak station is located nearby.

Service on Tacoma Link operates as indicated in the chart below:

Day	Direction	Time	Frequency
Monday – Friday	Tacoma Dome (Northbound)	5:00 a.m. – 6:36 a.m. 6:36 a.m. – 8:00 p.m. 8:00 p.m. – 10:00 p.m.	24 min. 12 min. 24 min.
ivioriuay – Friday	Theater District (Southbound)	5:12 a.m. – 6:48 a.m. 6:48 a.m. – 8:00 p.m. 8:12 p.m. – 10:12 p.m.	24 min. 12 min. 24 min.
Saturday	Tacoma Dome (Northbound)	7:48 a.m. – 10:00 p.m.	12 min.
Saturuay	Theater District (Southbound)	8:00 a.m. – 10:12 p.m.	12 min.
Sunday/Holiday	Tacoma Dome (Northbound)	9:48 a.m. – 5:48 p.m.	24 min.
Juliuay/Fibliuay	Theater District (Southbound)	10:00 a.m. – 6:00 p.m.	24 min.

Holiday schedules on Tacoma Link are operated on New Year's Day, Martin Luther King, Jr. Day, Presidents' Day, Memorial Day, Independence Day, Labor Day, Veterans Day, Thanksgiving Day, Christmas Eve and Christmas Day. Paratransit services for Tacoma Link are provided under contract by Pierce Transit.

No fares are collected on Tacoma Link as a result of Resolution R2016-10, which extended the fare-free designation of Tacoma Link until the opening of the Tacoma Link Expansion in 2022.



Link Light Rail

Opened:	2009
Fleet:	62 (154 on order)
Vehicles in Maximum Service:	50
Annual Ridership:	23,002,000
Track Length:	20.2 miles
Stations:	16
Adult Fare:	\$2.25 - \$3.25



Link light rail opened from Westlake Station inside the Downtown Seattle Transit Tunnel to Tukwila/International Blvd Station in Tukwila via the Rainier Valley in July 2009. In December 2009, the Airport Link project connected Tukwila/International Blvd Station to a new light rail station between the main terminal of Sea-Tac International Airport and the City of SeaTac. SeaTac/Airport Station also provides pedestrian access between the City of SeaTac and the north end of the terminal.

The year 2016 marked two service expansions in the Link light rail system. In March 2016, the \$1.9 billion University Link extension expanded the system 3.1 miles north from Westlake Station to University of Washington Station, with an additional stop located at Capitol Hill. This was the first extension of the light rail system since SeaTac/Airport station opened and connects downtown Seattle to University of Washington in only eight minutes. In September 2016, Link service extended south by 1.6 miles to Angle Lake Station, which serves as a major park-and-ride facility for the Link system.

To operate Link, Sound Transit owns 62 low-floor light rail cars from Kinkisharyo/Mitsui of Japan. Each 95-foot vehicle can seat 74 passengers and hold up to 194 in a target maximum load. As of 2017, 20 of the 60 vehicles (33% of the fleet) are equipped with APCs. The cars are currently paired into a mix of two- and three-car trains, and all Link stations have been constructed to accommodate up to four-car trains in the future. Day-to-day operations, maintenance and dispatch of Link as well as complementary paratransit service is contracted with King County Metro. Link vehicles are stored and maintained at the Link Operations & Maintenance Facility (OMF) in the SODO District on Airport Way South.

In Downtown Seattle, King County Metro and Sound Transit share the Downtown Seattle Transit Tunnel (DSTT) facilities at Convention Place, Westlake, University Street, Pioneer Square and International District/Chinatown Stations. Passengers may seamlessly transfer between regional bus services and Link at these stations, with additional local and regional connections on the surface. Besides the DSTT, bus connections are available at all other Link stations, with four stations featuring extensive bus connections and amenities:

- Mount Baker Station's construction also included the Mount Baker Transit Center, located east of the station across Rainier Avenue South and features bus layover facilities and three off-street bus bays.
- The Tukwila/International Blvd Station features a 600-stall park-and-ride lot and three bus bays located underneath the station, offering connections to King County Metro's RapidRide A and F Lines.
- SeaTac/Airport Station features two pedestrian bridges connecting both to the airport's parking garage
 and passenger terminal to the west and to International Blvd and four on-street bus bays to the east.
- University of Washington Station features a pedestrian overpass across Montlake Blvd to connect to bus routes on Pacific Street.

Construction continues on light rail extension projects across the region. Upcoming extensions to light rail include:

- University District, Roosevelt and Northgate in 2021
- East to Mercer Island, Bellevue and Redmond/Overlake in 2023
- North to Shoreline, Mountlake Terrace and Lynnwood, south to Federal Way, and east to Downtown Redmond in 2024

Other Sound Transit 3 projects further expand the Link light rail system to Ballard, West Seattle, Kirkland, Issaquah, Everett and Tacoma. A map of the ST3-approved Regional Rail system, including light rail, is available in Appendix E.

As of September 2016, service on Link operates as indicated in the chart below:

Day	Direction	Time	Frequency
Manday Friday	University of Washington via Downtown Seattle (Northbound)	4:43 a.m. – 5:48 a.m. 5:48 a.m. – 8:30 a.m. 8:30 a.m. – 2:52 p.m. 2:52 p.m. – 6:30 p.m. 6:30 p.m. – 10:00 p.m. 10:00 p.m. – 12:45 a.m.	12 min. 6 min. 10 min. 6 min. 10 min. 15 min.
Monday – Friday	Angle Lake via SeaTac /Airport (Southbound)	4:15 a.m. – 6:27 a.m. 5:57 a.m. – 9:21 a.m. 9:21 a.m. – 2:51 p.m. 2:51 p.m. – 7:21 p.m. 7:21 p.m. – 10:21 p.m. 10:12 p.m. – 12:36 a.m.	12 min. 6 min. 10 min. 6 min. 10 min. 15 min.
Saturday	University of Washington via Downtown Seattle (Northbound)	4:43 a.m. – 8:00 a.m. 8:00 a.m. – 10:00 p.m. 10:00 p.m. – 12:45 a.m.	12 min. 10 min. 15 min.
	Angle Lake via SeaTac /Airport (Southbound)	4:15 a.m. – 7:51 a.m. 7:51 a.m. – 10:21 p.m. 10:21 p.m.– 12:36 a.m.	12 min. 10 min. 15 min.
Sunday/Holiday	University of Washington via Downtown Seattle (Northbound)	5:43 a.m. – 8:00 a.m. 8:00 a.m. – 10:00 p.m. 10:00 p.m. – 11:45 p.m.	12 min. 10 min. 15 min.
	Angle Lake via SeaTac /Airport (Southbound)	5:15 a.m. – 7:51 a.m. 7:51 a.m. – 10:21 p.m. 10:21 p.m. – 11:36 p.m.	12 min. 10 min. 15 min.

Holiday schedules on Link are operated on New Year's Day, Memorial Day, Independence Day, Labor Day, Thanksgiving Day and Christmas Day.

Like Sounder, adult fares on Link are distance-based and currently range from \$2.25 for short-distance trips and increase in 25-cent increments up to \$3.25 for a trip between University of Washington and Angle Lake stations. Fares were last changed in March 2015 which increased Link base fares to be consistent with King County Metro fare rates. Corresponding monthly pass prices are \$81 to \$117. Senior/disabled fares are \$1.00 for all trips and youth and low income fares are \$1.50 for all trips. Ticket Vending Machines are available at each of the Link stations. As with Sounder, roving fare enforcement officers ensure that passengers have valid proof-of-payment while on-board or on station platforms.

One Regional Card for All (ORCA)

ORCA serves as most of the region's transit passes and transfer media. ORCA is accepted by the seven ORCA partner agencies, including Sound Transit, Community Transit, Everett Transit, King County Metro Transit (Metro), Kitsap Transit, Pierce Transit and Washington State Ferries. ORCA cards are also good for rides on the South Lake Union Streetcar and First Hill Streetcar. Riders using cash instead of an ORCA card to transfer between different agencies' systems must pay the full fare for each leg of their ride. King County Metro Transit still offers paper transfers that are good within their own system. An ORCA regional pass replaced the monthly PugetPass and is valid at face value on all of the participating ORCA agencies (except Washington State Ferries where additional fare may be necessary). Also available is an E-purse, or stored value used like cash to pay one's bus or train fare. The fare for the ride is deducted from the E-purse on an ORCA card, allowing riders to "pay as you go." The E-purse may also be used in combination with a pass. On a bus, passengers can tap their ORCA card at the card reader next to the driver. On Sounder or Link, riders must tap their card before boarding at platform card readers and again before exiting so that the correct amount is deducted. If a rider forgets to tap their card after exiting, they are charged the maximum fare possible from the starting station. With an ORCA card, transfers between buses and trains are automatically calculated and balances are applied to the connecting trips, so paper transfers are no longer needed. ORCA cards may be purchased at any transit costumer service office and at retail outlets. They are also sold at vending machines located at every rail station and selected bus transit centers.

III: AGENCY PERFORMANCE

Ridership in 2017

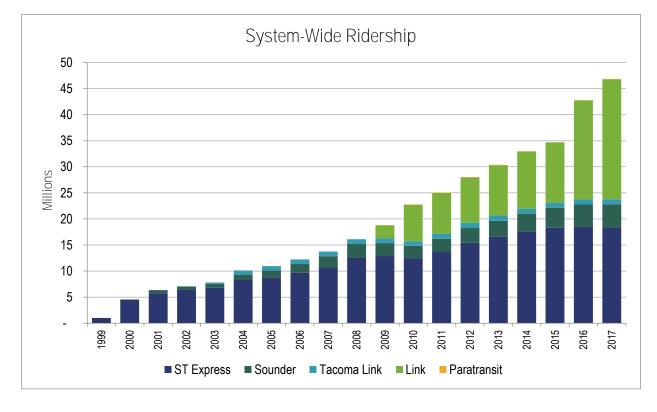
The year 2017 set a new record for ridership on Sound Transit services, building on Link route extensions in 2016 as well as additional service on Sounder. Since service began on ST Express in 1999 through the end of 2017, Sound Transit has carried over 372 million passengers throughout the Puget Sound region, carrying over 46.8 million passengers in 2017 on its buses and trains. In 2017 system-wide, Sound Transit averaged over 140,800 boardings each weekday.

For more detailed month, quarterly and annual ridership information, Sound Transit prepares monthly and quarterly reports that are posted the ST website at

www.soundtransit.org/Rider-Community/Rider-news/Quarterly-Ridership-Report

Figure 3 below shows the trends for system ridership since 1999.

FIGURE 3: TOTAL SOUND TRANSIT SYSTEM-WIDE RIDERSHIP 1999-2017



ST Express

Sound Transit's regional bus system, ST Express, served over 18.3 million passengers in 2017, consistent with ridership in 2016. At 2017's year end, ST Express has surpassed 218 million boardings since service began in September 1999. The partnerships formed with Community Transit, King County Metro and Pierce Transit has enabled Sound Transit to "roll out" a system that makes the most of the region's transportation resources and carries more passengers than any of Sound Transit's modes.

In 2017, ST Express carried about 64,000 passengers on average each weekday. Figure 4 below shows the trends for ridership on ST Express since 1999.



FIGURE 4: TOTAL ST EXPRESS RIDERSHIP 1999-2017

Sounder

Sounder commuter trains have carried over 40 million passengers since service began in September of 2000. In 2017, Sounder added the last of four roundtrips between Seattle, Tacoma and Lakewood approved as part of the Sound Transit 2 package, adding additional needed capacity during peak periods. These additional round trips have fueled ridership growth, setting a new record ridership number of over 4.4 million passengers in 2017. The 2017 ridership represents a 3% increase over 2016 ridership levels.

In 2017, Sounder carried over 17,200 passengers on an average weekday. Figure 5 below shows the trends for ridership on Sounder since 2000.

Sounder Ridership

Sounder Ridership

Sounder Ridership

Sounder Ridership

FIGURE 5: TOTAL SOUNDER COMMUTER RAIL RIDERSHIP 2000-2017

Tacoma Link

Tacoma Link has carried over 13.2 million passengers since it began operations in 2003. Tacoma Link carried over 967,000 passengers by the end of 2017, an increase of 3 percent over 2016.

In 2017, Tacoma Link carried nearly 3,300 passengers on average each weekday. Figure 6 below shows ridership trends on Tacoma Link since 2003.

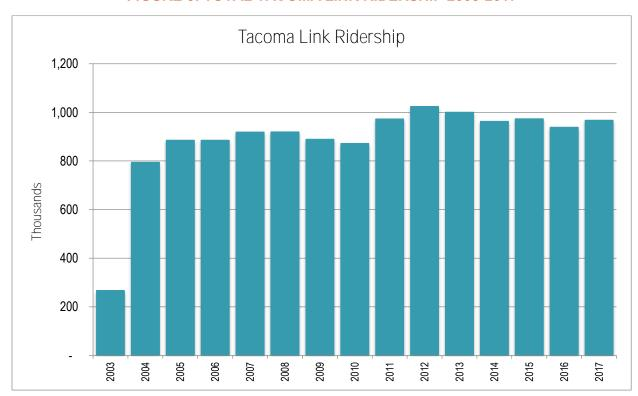


FIGURE 6: TOTAL TACOMA LINK RIDERSHIP 2003-2017

Link

Link light rail started operation in 2009, becoming Washington State's first-ever high-capacity rapid transit line. Service initially ran between Westlake Station in the Downtown Seattle Transit Tunnel and Tukwila/International Blvd Station and was extended to SeaTac/Airport Station on Dec. 19, 2009. Service expanded in both directions in 2016 and now operates between the University of Washington and Angle Lake stations, with 14 stations in between.

The Link light rail expansions have led to robust ridership growth, with 2017 ridership nearly double 2015 ridership. Approximately 23 million passengers rode Link in 2016 and over 100 million riders have taken Link since the line opened in 2009.

Link ridership tends to peak during the summer season when passengers use Link to access sporting events, entertainment and recreational destinations in downtown Seattle and the SODO/Stadium area and SeaTac Airport. Because of this, Link continues to show robust weekend ridership, especially during the busier summer months. In July 2017, weekday ridership peaked at around 76,000 average weekday boardings.

In addition and as described earlier in this document, during the 4th Quarter of 2015, 6-minute peak frequencies were implemented on Link light rail. The increased frequencies contributed to 12% increase in ridership during the quarter.

In 2017, Link carried over 72,000 passengers on average each weekday. Figure 7 below shows ridership trends on Link since 2009.



FIGURE 7: TOTAL LINK RIDERSHIP 2009-2017

Paratransit

With the start-up of Link light rail, Sound Transit also assumed a prominent role in providing paratransit service in the corridor served by this new rail line. Paratransit service is operated by several contractors for King County Metro and costs are shared between Metro and Sound Transit for the service area surrounding Link in downtown Seattle, Southeast Seattle, Tukwila and SeaTac. The ridership information here reflects only those trips that have been allocated to Sound Transit as part of its paratransit obligation for Link.

Approximately 60,000 passengers rode Link's paratransit service during 2017 and over 535,000 passengers have used this service since Link opened in 2009. Figure 8 below shows paratransit ridership allocated to Sound Transit since the start-up of Link. The decrease in ridership since 2013 is due to a change in how these rides are apportioned between King County Metro and Sound Transit. Paratransit ridership has remained constant even as Sound Transit's own share shown below has decreased. It's important to note that in early 2015, King County Metro modified the eligibility requirements for Paratransit service, contributing to the decrease in ridership in 2015.

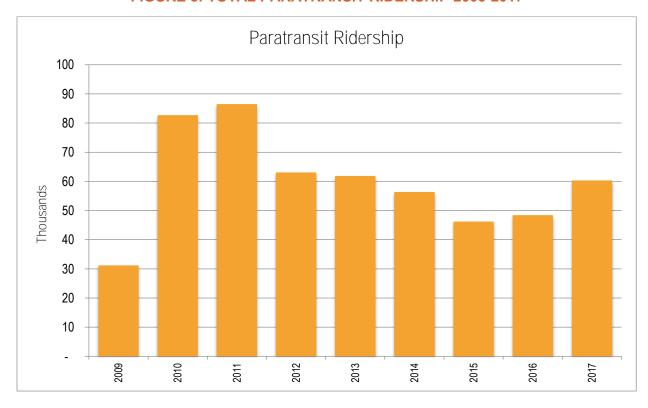


FIGURE 8: TOTAL PARATRANSIT RIDERSHIP 2003-2017

2017 Milestones and Policy Goals

Sound Transit set 26 ambitious goals for 2017 including efforts to aid existing customers, continue construction of the regional transit system, plan for future activities and maintain Sound Transit's commitment to the environment. Of these 26 goals, 21 of them were achieved during the year, with the remaining actively being worked on in 2018. Figure 9 highlights the goals set for the past year and the quarter they were slated for, with checkmarks indicating milestones that were met during the year.

FIGURE 9: SOUND TRANSIT MILESTONES ACHIEVED IN 2017



State Transportation System Policy Goals

In 2017, Sound Transit contributed to the state's transportation system policy goals (as stated in RCW 47.04.280) through the following action strategies:

- Preservation. We continued to maintain our equipment and facilities and to operate public transit services.
- **Safety.** We operated our transit vehicles in a safe manner, maintained a group of safe and secure facilities and kept a regular schedule of light and heavy maintenance of buses and trains.
- **Mobility.** By carrying over 46.8 million riders in 2017, we contributed to better air quality and greater ease of travel while mitigating traffic congestion for residents of the Puget Sound region.
- **Environment.** We maintained our ISO 14001 certification of our Environmental and Sustainability Management System.
- Stewardship. Sound Transit continuously implements service efficiencies on ST Express routes by shifting resources from low-productivity routes to highly used routes to increase service and relieve overcrowding.

IV: PLANNED ACTION STRATEGIES, 2018 - 2023

The activities in Section VII are action strategies that will contribute to the following transportation goals:

- Preservation. We will continue to maintain our equipment and facilities.
- **Safety.** We will continue to operate our transit vehicles in a safe manner, maintain a group of safe and secure facilities and keep a regular schedule of light and heavy maintenance of buses and trains.
- **Mobility.** We will continue operating Link, Tacoma Link, ST Express and Sounder modes, allowing for fast, frequent, car-free travel options for area residents and visitors.
- Environment. We improve the environment of the Central Puget Sound region by carrying hundreds
 of thousands people each day in our trains and buses, decreasing air pollution and greenhouse
 gases by roughly 445,000 tons, which is equivalent to saving over 50 million gallons of gas
 annually.²
- Stewardship. We will remain a solid transit system that the citizens of the region can rely on.

V: PLANNED ACTIVITIES, 2018 - 2023

The following matrices describe the planned activities to be undertaken by Sound Transit for 2018-2023. These activities include the deployment of new transit service, facility construction and/or equipment purchases. Activities include any projects in the Sound Transit 2 program whose schedules are known at this time. Preservation activities are also noted; all other items are considered expansion activities. More detailed project information can be found in the Transit Improvement Plan or TIP available on our website. https://www.soundtransit.org/sites/default/files/sound-transit-adopted-2018-transit-improvement-plan.pdf. Project descriptions and timelines are also available at https://www.soundtransit.org/Projects-and-Plans/Find-a-Project.

² Sound Transit 2016 Sustainability Progress Report

2018	Planned Activities
Planning	 Continue developing plan for ST Express and Link service with a rail-only Downtown Seattle Transit Tunnel Develop plan for closure of Montlake Freeway Station in 2019 Begin planning for ST Express service after ST2 full build-out Begin planning for SR522 and 145th BRT Begin planning for I-405 BRT Begin Bus on Shoulder feasibility study Begin final design for Federal Way Link Extension Begin final design for Puyallup and Sumner Station Access improvements Begin final design for Sounder Maintenance Base
Services	Continue service of ST Express, Sounder, Tacoma Link, Link (Preservation)
Facilities	 Complete Lynnwood Link final design Complete Tacoma Trestle construction Begin Lynnwood Link construction Begin Downtown Redmond Link construction Begin Hilltop Tacoma Link construction Continue construction on East Link and Operations and Maintenance Facility (OMF) East

2019	Planned Activities
Planning	 Continue planning for ST Express service after ST2 full build-out Complete Downtown Redmond Link final design Begin final design for Kent and Auburn Station Access improvements
Services	Continue service of ST Express, Sounder, Tacoma Link, Link (Preservation)
Facilities	 Begin Federal Way Link construction Begin Downtown Redmond Link construction Continue construction on East Link, Lynnwood Link and OMF East Continue Hilltop Tacoma Link construction
Equipment	 Receive 1 new Sounder locomotive and 3 new passenger cars Begin receiving new Link vehicles for Northgate Link extension

2020	Planned Activities
Planning	 Continue planning for ST Express service after ST2 full build-out Begin planning for Everett Link Extension Begin planning for Operations and Maintenance Facility North
Services	Continue service of ST Express, Sounder, Tacoma Link, Link (Preservation)
Facilities	 Complete East Link property acquisition Continue construction on East Link, Lynnwood Link, Federal Way Link, Downtown Redmond Link and OMF East Begin final design of BRT Maintenance Base Continue Hilltop Tacoma Link construction
Equipment	Continue to receive new Link vehicles for Northgate and East Link extension

2021	Planned Activities
Planning	 Continue planning for ST Express service after ST2 full build-out Begin final design for I-405 BRT Begin final design for SR522 and 145th BRT Begin final design for N Sammamish Park-and-Ride Begin final design for Operations and Maintenance Facility South Begin final design for Sounder North Parking and Access improvements
Services	 Continue service of ST Express, Sounder, Tacoma Link, Link (Preservation) Begin Northgate Link extension revenue service
Facilities	 Complete Operations and Maintenance Facility East Complete Northgate Link Extension construction Continue construction on East Link, Lynnwood Link, Federal Way Link, Downtown Redmond Link Continue Hilltop Tacoma Link construction
Equipment	 Receive 5 light rail vehicles for Hilltop Tacoma Link extension Continue to receive new Link vehicles for East and Lynnwood Link extensions Receive 13 42-ft buses, 30 40-foot buses and 2 60-foot buses. (Preservation)

2022	Planned Activities
Planning	 Continue planning for ST Express service after ST2 full build-out Begin final design of West Seattle Link Extension Begin final design for Tacoma Dome Link Extension
Services	 Continue service of ST Express, Sounder, Tacoma Link, Link (Preservation) Begin Hilltop Tacoma Link extension revenue service
Facilities	 Begin construction on BRT Maintenance Base Complete construction on Puyallup and Sumner Station Access improvements Continue construction on East Link, Lynnwood Link, Federal Way Link, Downtown Redmond Link
Equipment	 Receive 37 60-ft Hybrid buses. (Preservation) Continue to receive new Link vehicles for East and Lynnwood Link expansion.

2023	Planned Activities
Planning	 Continue planning for ST Express service after ST2 full build-out Begin final design of Ballard Link Extension
Services	 Continue service of ST Express, Sounder, Tacoma Link, Link (Preservation) Begin East Link Extension revenue service Revise ST Express service to integrate with East Link
Facilities	 Complete construction on BRT Maintenance Base Complete East Link construction Complete construction on Kent and Auburn Station Access improvements Begin construction on Sounder North Parking and Access improvements Continue construction on Lynnwood Link, Federal Way Link, Downtown Redmond Link
Equipment	Continue to receive new Link vehicles for East Link, Lynnwood Link and Federal Way Link extensions

VI: CAPITAL IMPROVEMENT PROGRAM, 2017 – 2023

(In Thousands)

Improvement & Preservation	2017	2018	2019	2020	2021	2022	2023
Fixed Route Service (ST Express)	\$ 119,071	\$ 75,184	\$ 161,755	\$ 243,615	\$ 151,119	\$ 51,197	\$ 81,058
Commuter Rail (Sounder)	100,891	80,986	183,435	113,843	102,250	113,172	174;606
Light Rail (Link & Tacoma Link)	1,230,164	1,639,091	1,805,048	2,104,100	2,198,154	1,416.676	1,569,363
Bus Rapid Transit	105	-	54,732	26,022	87,728	145,414	125,255
Service Delivery	-	50,266	19,165	3,056	21,822	1,749	243
Administration	3,647	10,714	5,760	6,226	4,049	3,795	1,400
System-wide	-	78,594	75,748	81,722	45,141	39,958	44,494
Total	\$ 1,334,806	\$1,859,650	\$2,143,889	\$2,334,610	\$2,459,145	\$1,720,763	\$ 1,915,360

VII: OPERATING DATA, 2017 – 2023

Fixed Route Bus (ST Express)	2017	2018	2019	2020	2021	2022	2023
Revenue Vehicle Hours	626,347	617,710	617,710	617,710	617,710	617,710	617,710
Total Vehicle Hours	784,741	794,780	794,780	794,780	794,780	794,780	794,780
Revenue Vehicle Miles	11,999,433	12,118,429	12,118,429	12,118,429	12,118,429	12,118,429	12,118,429
Total Vehicle Miles	16,344,866	16,557,882	16,557,882	16,557,882	16,557,882	16,557,882	16,557,882
Passenger Trips	18,374,834	18,860,000	18,960,000	19,060,000	19,150,000	19,250,000	19,350,000
Diesel Fuel Consumed (Gallons)	2,497,428	N.A.	N.A.	N.A.	N.A.	N.A.	N.A.
CNG Fuel Consumed (Gallons)	866,756	N.A.	N.A.	N.A.	N.A.	N.A.	N.A.
Fatalities	0	N.A.	N.A.	N.A.	N.A.	N.A.	N.A.
Injuries (Non-Major Incident Reports)	45	N.A.	N.A.	N.A.	N.A.	N.A.	N.A.
Collisions	16	N.A.	N.A.	N.A.	N.A.	N.A.	N.A.
Commuter Rail (Sounder)	2017	2018	2019	2020	2021	2022	2023
Revenue Vehicle Hours	63,935	74,789	74,800	74,800	74,800	74,800	74,800
Total Vehicle Hours	68,648	80,725	80,700	80,700	80,700	80,700	80,700
Revenue Vehicle Miles	1,919,660	2,327,812	2,327,800	2,327,800	2,327,800	2,327,800	2,327,800
Total Vehicle Miles	1,977,045	2,391,367	2,391,400	2,391,400	2,391,400	2,391,400	2,391,400
Passenger Trips	4,445,568	4,650,000	4,810,000	4,970,000	5,140,000	5,310,000	5,490,000
Diesel Fuel Consumed (gallons)	1,318,959	N.A.	N.A.	N.A.	N.A.	N.A.	N.A.
Fatalities	0	N.A.	N.A.	N.A.	N.A.	N.A.	N.A.
Injuries (Non-Major Incident Reports)	0	N.A.	N.A.	N.A.	N.A.	N.A.	N.A.
Collisions	1	N.A.	N.A.	N.A.	N.A.	N.A.	N.A.
Tacoma Link Light Rail	2017	2018	2019	2020	2021	2022	2023
Revenue Vehicle Hours	9,816	9,900	9,900	9,900	9,900	13,800	25,600
Total Vehicle Hours	9,856	9,937	9,900	9,900	9,900	13,900	25,700
Revenue Vehicle Miles	75,604	76,000	76,200	76,200	76,200	105,900	238,600
Total Vehicle Miles	75,879	76,500	76,500	76,500	76,500	106,800	197,600
Passenger Trips	972,998	940,000	970,000	1,020,000	1,060,000	1,240,000	1,720,000
Electricity Consumed (Kwh)	405,511	N.A.	N.A.	N.A.	N.A.	N.A.	N.A.
Fatalities	0	N.A.	N.A.	N.A.	N.A.	N.A.	N.A.
Injuries (Non-Major Incident Reports)	3	N.A.	N.A.	N.A.	N.A.	N.A.	N.A.
Collisions	2	N.A.	N.A.	N.A.	N.A.	N.A.	N.A.
Link Light Rail	2017	2018	2019	2020	2021	2022	2023
Revenue Vehicle Hours	251,376	263,064	263,100	263,100	263,100	405,000	503,000
Total Vehicle Hours	265,554	274,625	274,600	274,600	274,600	422,800	525,100
Revenue Vehicle Miles	5,153,872	5,269,034	5,269,000	5,269,000	5,269,000	8,019,200	11,104,500
Total Vehicle Miles	5,466,531	5,641,552	5,641,600	5,641,600	5,641,600	8,685,400	12,027,100
Passenger Trips	23,002,263	25,200,000	26,400,000	27,300,000	30,500,000	42,900,000	50,500,000
i accongo: impo		20,200,000	20,700,000	21,000,000	00,000,000	72,500,000	00,000,000
Flectricity Consumed (Kwh)			NΑ	NΑ	NΑ	NΑ	NΔ
Electricity Consumed (Kwh) Fatalities	25,532,556	N.A.	N.A. N A				
Fatalities	25,532,556 1	N.A. N.A.	N.A.	N.A.	N.A.	N.A.	N.A.
	25,532,556	N.A.					

VIII: ANNUAL REVENUES & EXPENDITURES, 2017 – 2023

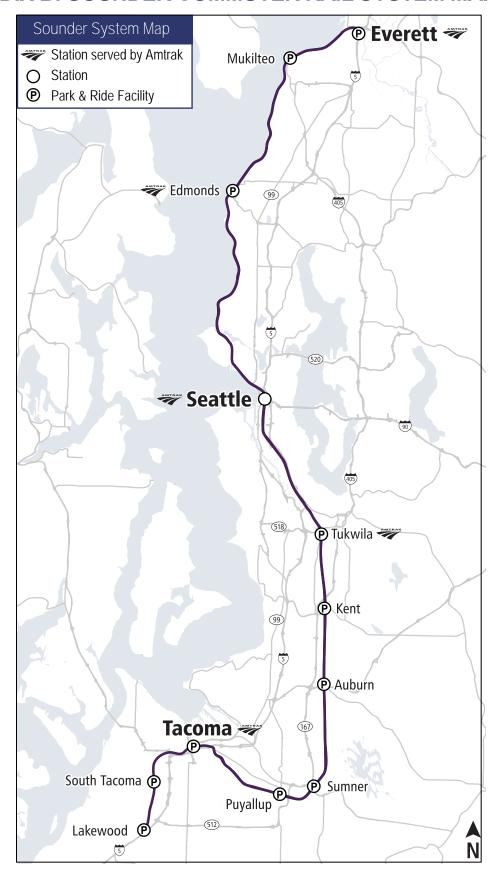
(In Thousands)

Annual Revenues		2017		2018		2019		2020		2021		2022		2023
Sales Tax	\$	1,119,719	\$	1,233,109	\$	1,266,524	\$	1,304,733	(\$ 1,353,127	5	\$ 1,403,342	\$	1,457,883
MVET	_	280,382		310,875		323,483		332,277		341,577		351,883		362,206
Rental Car Tax	_	3,548		3,702		3,813		3,927		4,045		4,166		4,291
Property Tax	_	140,869		145,558		149,092		151,971		154,773		157,660		160,636
Farebox Revenue	_	90,326		94,035		97,113		99,318		105,330		128,415		142,464
Federal Operating Funds	_	11,914		-		-		-		-		-		-
Other Operating Revenue	_	18,960		14,413		71,983		54,422		32,748		15,111		12,352
Realized & Unrealized Interest Earned	-	16,897		23,917		18,992		16,948		13,245		4,990		8,650
Total	\$	1,682,616	\$	1,825,608	\$	1,931,000	`	\$ 1,963,595	,	\$ 2,004,844	(\$ 2,065,567	\$	2,148,482
Operating Expenses		2017		2018		2019		2020		2021		2022		2023
Annual Operating	\$	265,746	\$	337,827	\$	342,916	\$	355,383	\$	380,486	\$	398,799	\$	450,920
Expenses	_ Ψ		Ψ		Ψ		Ψ		Ψ		Ψ		Ψ	
Paratransit Expenses	_	2,044		1,968		1,930		1,996		2,447		2,963		4,666
Leases	_	15,758		20,032		20,334		11,712		12,539		13,143		14,860
State of Good Repair	_	-		-		-		74,458		102,702		121,125		118,508
Other – System-wide	_	9,102		125,307		130,177		146,500		152,600		119,922		131,275
Interest	_	15,656		-		-		-		-		-		-
Depreciation	_	162,896		-		-		-		-		-		-
Donations to other Governments		279,282		-		-		-		-		-		-
Total	\$	750,484	\$	485,134	\$	495,358	\$	590,049	\$	650,774	\$	655,951	\$	720,229
Debt Service		2017		2018		2019		2020		2021		2022		2023
Dept Service														
Interest	\$	97,582	\$	101,702	\$	99,769	\$	98,730	\$	107,177	\$	114,766	\$	127,648
Principal	_	33,235		35,560		39,520		42,915		54,300		58,390		62,670
Total	\$	130,817	\$	137,262	\$	139,289	\$	141,645	\$	161,477	\$	173,156	\$	190,318
Annual Capital Purchase Obligations		2017		2018		2019		2020		2021		2022		2023
Total Formula Grants	\$	20.014	¢	95,543	\$	107,368	¢	61,220	¢	60,330	\$	61,303	¢	62.070
	_ Ф	29,014	\$	•	Þ		\$		\$		Ф		\$	63,978
Other Capital Grants	-	341,732		200,000		225,000		225,000		215,000		210,000		200,000
Debt Proceeds	- ф	270 747	ф	188,026	ф	574,285	ф	874,101	ф	728,023	ф	446,924	ф	301,866
Total	\$	370,747	\$	483,570	\$	906,653	\$	1,160,321	\$	1,003,353	\$	718,227	\$	565,844
Ending Balances, December 31		2017		2018		2019		2020		2021		2022		2023
Unrestricted Cash and Investments	\$	1,311,726	\$	747,002	\$	642,660	\$	453,284	\$	33,779	\$	216,554	\$	5,001
Operating Reserve	-	68,487		87,895		89,598		92,971		98,384		98,577		109,726
Capital Reserve Funds	-	326,071		345,851		354,497		363,360		372,444		381,755		391,299
Debt Service Fund	-	80,298		74,192		74,192		74,192		74,192		74,192		82,248
Total	\$	1,786,582	4	1,254,939	4	1,160,947	¢	983,807	\$	578,799	\$	7 4,192 771,067	¢	62,246 588,274
iviai	Φ	1,700,002	Φ	1,204,707	Φ	1,100,747	\$	700,007	Φ	510,177	Φ	111,001	\$	J00,Z74

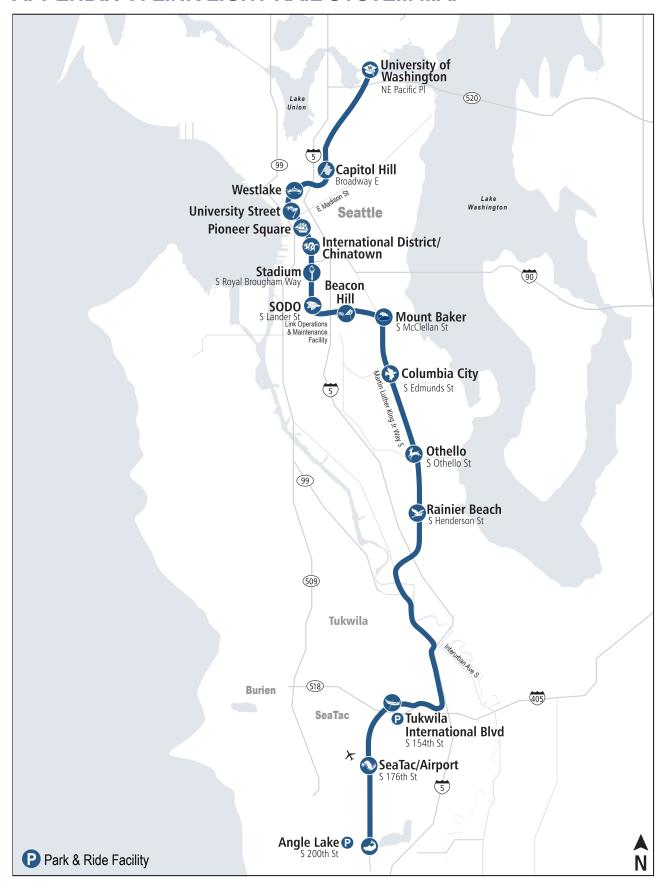
APPENDIX A: 2017 SOUND TRANSIT SYSTEM MAP

SOUND TRANSIT CURRENT SERVICE Everett N Link Light Rail 510 512 532 University of Washington—Seattle— SeaTac/Airport—Angle Lake ©Eastmont Tacoma Dome–Theater District South Everett Sounder Commuter Rail Everett-Seattle Sounder 511 512 532 9 Ash Way ST Express Regional Bus **Bold** = Route terminus Alderwood Mall Everett-Seattle Express 511 Ash Way–Seattle Express Lynnwood (P) 511 Everett/Lynnwood–Seattle Express Edmonds @ 513 Everett-Seattle Express Mountlake 512 — Terrare Woodinville–Seattle Express 532 Everett-Bellevue Express Forest Park 522 522 Lynnwood-Bellevue Express 535 Kirkland-University District Express Overlake-University District Express 540 oreline Lake City 522 541 542 Redmond-University District Express 532 P Brickyard 535 Redmond-Seattle Express 545 Bellevue–Seattle Express Issaquah–Seattle Express 550 532 ® Totem Lake 535 Northgate 554 542 Green Lake® Redmond ® ® Bear Creek 542 545 Issaquah–Northgate Express Kirkland of 540 ® South Evergreen Kirkland Point 556 Issaquah–University District– Northgate Express 586 Unin Was 540 556 541 586 542 Bellevue–Sea-Tac Airport/West Seattle Express Overlake Ti Overlake Auburn-Renton-Overlake Express Sammamish 541 Kent-Overlake Express 532 556 535 560 550 566 510 545 590 511 550 592 512 554 594 513 577 595 522 578 574 Lakewood-Sea-Tac Airport Express Seattle Westlake University Street Federal Way–Seattle Express Bellevue 578 Puyallup-Federal Way-Seattle Express Lakewood-Puyallup Express 580 International District/Chinatown & King Street South Sammamish 586 Tacoma-University District Express 554 555 556 Tacoma–Seattle Express Stadium 590 550 555 556 Eastgate 554 555 S56 P Issaquah Highlands SOD 592 DuPont–Lakewood–Seattle Express Mount DuPont—Lakewood—Tacoma— Seattle Express 594 Baker Columbia City ssaquah @ 595 Gig Harbor–Seattle Express 596 Bonney Lake–Sumner Express Westwood Village Bus Fare Zone Boundary P Park & Ride Ferry Terminal Sea-Tac Airport Tukwila/ International Blvd Limited Service Amtrak 560 Renton ★ SeaTac/Airpor Angle Lake Kent/DesMoines ® 574 Star Lake (P 574 566 Ap Auburn Park & Ride P)Auburn Tacoma Theater District Commerce Street S94 Convention Center Union Station \$ 25th Service to Gig Harbor and Purdy is funded by Pierce Transit Narrows ® 595 P Lakeland Hills Tacoma Community College 574 590 586 594 South Tacon Puyallup Fairgrounds ®⁴⁵⁸⁰ Red Lot Lakewood 574 594 wne Center O ood (P) 574 592 580 594 594 ⊕∠596 Bonney Lake o Lot (580) South Hill DuPont ® 592 **SOUNDTRANSIT** Nov. 2017

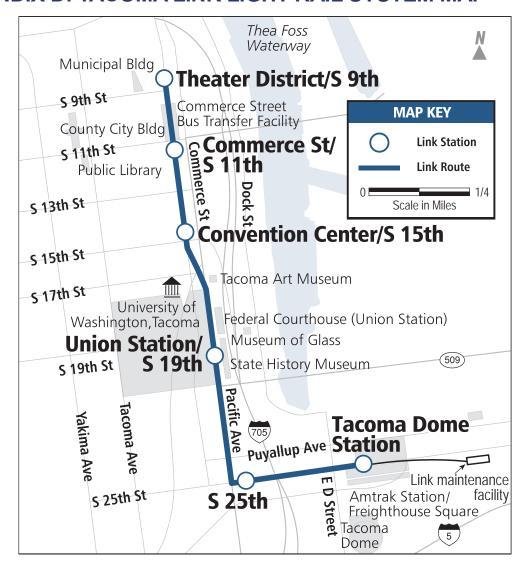
APPENDIX B: SOUNDER COMMUTER RAIL SYSTEM MAP



APPENDIX C: LINK LIGHT RAIL SYSTEM MAP



APPENDIX D: TACOMA LINK LIGHT RAIL SYSTEM MAP



APPENDIX E: CURRENT SERVICE AND PROPOSED FUTURE PROJECTS



APPENDIX F: REGIONAL FACILITIES SERVED BY SOUND TRANSIT (AS OF DECEMBER 2017)

			CONNECTI	NG SERVICES		
FACILITY	Sound Transit	King County Metro	Community Transit	Pierce Transit	Other *	Designated Parking Spaces
15th Ave NE & NE 45th Ave ++	540, 541, 542, 556, 586	43, 44, 45, 48, 49, 70, 71, 73, 167, 197, 271, 277	810, 821, 855, 860, 871, 880			None
Alderwood Mall ++	535		107, 115, 116, 196			None
Angle Lake Station	Link	А				1050 (Garage) 70 (Surface Lot)
Ash Way Park-and-Ride	511, 512, 532	952	109, 112, 115, 116, 119, 196, 201, 202, 410, 413, 415, 810, 860, 880			1,019
Auburn Park-and-Ride	566	180, 952				358
Auburn Station	Sounder, 566, 578	180, 181, 186, 910, 915, 917		497		633 (Garage) 113 (Surface Lot)
Ballinger Way (Lake Forest Park) ++	522	308, 309, 312, 331, 342, 372				None
Beacon Hill Station	Link	36, 60, 107				None
Bear Creek Park-and-Ride	545	216, 248, 268, 269, 982, Redmond Loop				283
Bellevue Transit Center	532, 535, 550, 555, 556, 560, 566, 567	B, 226, 232, 234, 235, 237, 240, 241, 246, 249, 271, 342				None
Bonney Lake Park-and-Ride	596					356
Bothell Park-and-Ride	522, 535	238, 243, 312, 342, 372				220
Brickyard Freeway Station/Park-and-Ride	532, 535	236, 237, 238, 255, 257, 311, 342, 952				443
Burien Transit Center	560	F, 120, 121, 122, 123, 131, 132, 166, 180, 631				488
Canyon Park Freeway Station/Park-and-Ride	532, 535	952	105, 106, 120, 435			302

			CONNECTI	NG SERVICES		
FACILITY	Sound Transit	King County Metro	Community Transit	Pierce Transit	Other *	Designated Parking Spaces
Capitol Hill Station	Link	8, 9, 10, 43, 49, 60			First Hill Streetcar	None
Columbia City Station	Link	50, 106				None
Commerce Street Station/S 11th St	Tacoma Link, 590, 594			1, 2, 3, 11, 13, 16, 28, 41, 42, 45, 48, 57, 63, 102, 400, 500, 501	ICT: 603, 605, 612	None
Convention Center Station/S 15th St	Tacoma Link, 590, 594			1, 3, 13, 41, 42, 63, 102, 400, 500, 501	ICT: 603, 605, 612	None
DuPont Station	592, 594					126
Eastgate Freeway Station	554, 556	212, 216, 218, 219				None
Eastgate Park-and-Ride	555	212, 217, 221, 226, 240, 241, 245, 246, 271				1,614
Eastmont Park-and-Ride	513				ET: 29	389
Edmonds Station/Ferry Terminal	Sounder		116, 130, 196, 416		Amtrak, Washington State Ferries	259
Everett Station	510, 512, 532, Sounder		Swift, 201, 202, 270, 271, 280		ET: 3, 4, 6, 7, 8, 17, 18, 29 ST: 90X IT: 412 Amtrak Greyhound Trailways	1,107
Evergreen Point Freeway Station/Park-and-Ride	540, 541, 542, 545, 555, 556	167, 252, 255, 257, 268, 277, 311	424			48
Evergreen Way/79th SE ++	513				ET: 3, 7	None
Federal Way Transit Center	574, 577, 578	A, 179, 181, 182, 183, 187, 193, 197, 901, 903		402, 500, 501		1,190
Green Lake Park-and-Ride	542	45, 62, 63, 64, 76, 316				411
I-5/SR-512 Park-and-Ride	574, 580, 592, 594			3, 4	ICT: 603, 605, 612, 620	493

			CONNECTI	NG SERVICES		
FACILITY	Sound Transit	King County Metro	Community Transit	Pierce Transit	Other *	Designated Parking Spaces
I-90 & Rainier Freeway Station	550, 554	7, 9, 106, 111, 114, 212, 214, 216, 217, 218, 219				None
International District/Chinatown Station +	Link, 550	41, 74, 101, 102, 150, 255				None
Issaquah Highlands Park- and-Ride	554, 555, 556	200, 216, 218, 219, 269, 628				1,010
Issaquah Transit Center/Park-and-Ride	554, 555, 556	200, 208, 214, 269, 271				819
Kent Station	Sounder, 566, 567	150, 153, 158, 159, 164, 166, 168, 169, 180, 183, 913, 914, 916, 952				877 (Garage) 119 (Surface Lot)
Kent-Des Moines Freeway Station/Park-and-Ride	574	158, 159, 166, 192, 193, 197				370
Kimball Drive Park-and-Ride	595			100, 101, 102		306
King Street Station	Sounder, Various Bus Routes	Various Bus Routes	Various Bus Routes		Amtrak, Trailways, Central Washing Airporter, Bolt Bus, Dungeness Line	None
Kingsgate Park-and-Ride		235, 238, 244, 252, 255, 257, 277, 930				502
Kirkland Transit Center	540	234, 235, 236, 238, 245, 248, 255				None
Lakewood Station	Sounder, 580, 592, 594				ICT: 603, 605, 612, 620	600
Lakewood Transit Center/Towne Center	574			2, 3, 4, 48, 202, 206, 212, 214	Go Transit 7	None
Lynnwood Transit Center/Park-and-Ride	511, 512, 535		107, 112, 113, 115, 116, 120, 130, 201, 202, 402, 421, 422, 425, 810, 821, 855			1,370

			CONNECTI	NG SERVICES		
FACILITY	Sound Transit	King County Metro	Community Transit	Pierce Transit	Other *	Designated Parking Spaces
Mercer Island Park-and- Ride	550, 554	201, 204, 216, 630, 892, 989				447
Mountlake Terrace Freeway Station/Park-and-Ride	511, 512, 513	347	111, 112, 119, 130, 410, 413, 415, 435, 810, 871			877
Mukilteo Station/Ferry Terminal	Sounder		113, 417, 880		ET: 18, 70X Washington State Ferries	63
Narrows Park-and-Ride	595			100		195
NE 125th St. (Lake City) ++	522	41, 64, 65, 75, 309, 312, 330, 372				None
NE 145th Freeway Station/North Jackson Park- and-Ride	512	301, 303, 304, 308, 347, 373, 661				68
NE 30th/Kennydale Freeway Station	560	111, 167, 342, 952				50 (Leased)
NE 45th St Freeway Station	512	44, 63, 64, 76, 301, 316, 355, 661	810, 821, 855, 860, 871, 880			None
Newport Hills Freeway Station/Park-and-Ride	560	111, 167, 342, 952				275
Northgate Transit Center/Park-and-Ride	555, 556	26, 40, 41, 63, 67, 75, 303, 345, 346, 347, 348				296
Othello Station	Link	36, 50, 106				None
Overlake Transit Center	541, 542, 545, 566, 567	B, 232, 243, 244, 245, 249, 268, 269, 982, 992			Microsoft Connector	222
Pioneer Square Station +	Link, 550	41, 74, 101, 102, 150, 255				None
Purdy Park-and-Ride	595	100, 102			Purdy Connection	200
Puyallup Fairgrounds Red Lot	580			400		219
Puyallup Station	Sounder, 578, 580			400, 402, 409, 425		364
Rainier Beach Station	Link	9, 106, 107				None

			CONNECTI	NG SERVICES		
FACILITY	Sound Transit	King County Metro	Community Transit	Pierce Transit	Other *	Designated Parking Spaces
Redmond Transit Center/Park-and-Ride	542, 545	B, 221, 224, 232, 243, 248, 930, 931				377
Renton Transit Center/Park- and-Ride	560, 566	F, 101, 105, 106, 107, 143, 148, 153, 167, 169, 240, 342, 907, 908				150
S 25th St Station	Tacoma Link			1		None
SeaTac/Airport Station	Link, 560, 574	A, 156, 180				None
SODO Station	Link, 590, 594, 595	50, 101, 102, 150, 177, 178, 190				None
South Bellevue Park-and-Ride	550, 555, 556	241, 249, 981				None
South Everett Freeway Station/Park-and-Ride	510, 512, 532				ET: 29	397
South Kirkland Park-and-Ride	540	234, 235, 249, 255				833
South Sammamish Park- and-Ride	554	216, 219, 269				265
South Tacoma Station	Sounder			3, 53		220
SR-520 & NE 51st St Freeway Station ++	542, 545	232, 245, 268, 269				None
SR-520/Montlake Blvd Freeway Station	540, 541, 542, 545, 555, 556	43, 48, 167, 252, 255, 257, 268, 271, 277, 311	424			None
Stadium Station	Link, 590, 594, 595	101, 102, 124, 150, 177, 178, 190				None
Star Lake Freeway Station/Park-and-Ride	574	177, 178, 183, 190, 192, 193, 197				540
Sumner Station	Sounder, 578, 596					302 (+48 leased)
Tacoma Community College Transit Center	595			1, 2, 10, 16, 28, 52, 53, 100		95

			CONNECTI	NG SERVICES		
FACILITY	Sound Transit	King County Metro	Community Transit	Pierce Transit	Other *	Designated Parking Spaces
Tacoma Dome Station	Sounder, Tacoma Link, 574, 586, 590, 594			13, 41, 42, 102, 400, 500, 501	ICT: 603, 605, 612 Greyhound, Amtrak, Trailways	2,337
Theater District/ S 9th St Station	Tacoma Link			11		None
Totem Lake Freeway Station	532, 535	235, 237, 238, 243, 252, 255, 257, 277, 311, 342, 930, 952	424			None
Tukwila International Blvd Station	Link	A, F, 124, 128				600 (+62 leased)
Tukwila Station	Sounder	F, 154			Amtrak	390
Union Station/S 19th St.	Tacoma Link, 590, 594			1, 41, 42, 102, 400, 500, 501	ICT: 603, 605, 612	None
University of Washington Station	Link, 540, 541, 542, 556, 586	31, 32, 43, 44, 45, 48, 65, 67, 71, 73, 75, 78, 167, 197, 271, 277, 372, 373	810, 821, 855, 860, 871, 880			None
University Street Station+	Link, 550	41, 74, 101, 102, 150, 255				None
UW-Bothell/Cascadia Community College	522, 535	238, 312, 372, 931	105, 106			None
Westlake Station+	Link, 550	41, 74, 101, 102, 150, 255				None
Woodinville Park-and-Ride	522	236, 237, 238, 311, 931				438
Yarrow Point/Clyde Hill Freeway Station	540, 541, 542, 545, 555, 556	167, 242, 246, 252, 255, 257, 268, 277, 311				None

⁺ Downtown Seattle Transit Tunnel (DSTT) Connections Only ++ Non-Major Transfer Centers

^{*}ET: Everett Transit; ICT: Intercity Transit; IT: Island Transit; ST: Skagit Transit